# Simultaneous Localization and Mapping

#### Final Project Presentation in Lab Course Applied Computer Vision for Robotics

Frank Gerling, Michael Haus, Marvin Ludersdorfer and Matthias Wisniowski

Technische Universität München Departement of Informatics Institute of Robotics and Embedded Systems

#### Juli 17th, 2013

What is it all about?	How does it work?	Difficulties	Conclusion

## Outline

What is it all about?

How does it work?

Difficulties

Conclusion

## What is it all about?


#### Combine

- ► Stereo SLAM (Sparse Stereo Matching)
- Dense Disparity Maps

to get a dense 3d point cloud representation of the world.

## Sparse Matching?

#### Recall assignment sheet 3



### Dense Matching?

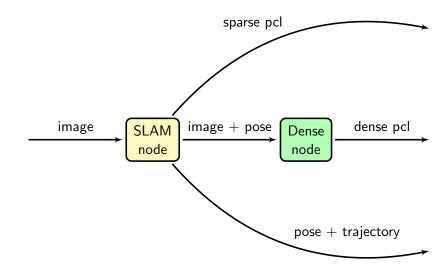
#### Recall assignment sheet 4



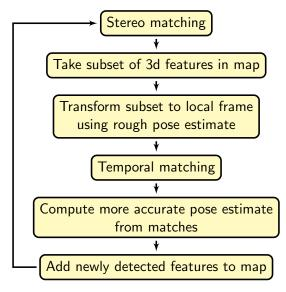
### What does it look like?



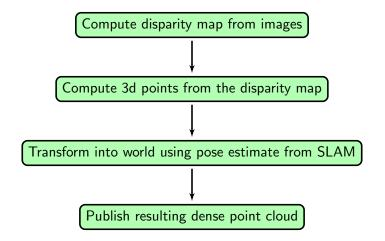
## How does it work?



## SLAM



### Dense Reconstruction




### Demo Time - Flow



### Demo Time - Sparse



## Demo Time - Dense



## Difficulties & Features

Biggest issues:

- Running time
- Descriptor to use
  - Needs to be invariant to scaling and rotation
  - Using OpenCV implementation of BRIEF64
- Memory consumption
- Noise

# Conclusion

- $\blacktriangleright \ \mathsf{SLAM} + \mathsf{Dense} \ \mathsf{point} \ \mathsf{cloud}$
- Possible extensions
  - Some refinement needed for turns
  - Motion model (Kalman filter)
  - Optimization of the map (detect revisited areas)

Conclusion

#### Thank you for your attention! Questions? Input?

